



Reception Survey of 200kW MW AM-DRM Transmitter at Bangaluru in Simulcast & Pure DRM Modes

Reception Survey of 200kW MW AM-DRM Transmitter at Bangaluru in Simulcast & Pure DRM Modes

Prasar Bharti India's Public Service Broadcaster O/o Additional Director General (R&D) Research Department All India Radio & Doordarshan 14-B, I.P. Estate, Ring Road New Delhi – 110002

Report No. RD/2015/910 Dated 13.07.15

Section:

Propagation Laboratories

Objective:

Reception survey of 200kW MW of AM-DRM transmitter at Bangalore in Simulcast & Pure DRM Modes

Team:

- 1. Md Javed Shams, Assistant Engineer (Team Leader)
- 2. Chandraballabh, Senior Technician
- 3. Sushil Kumar, Technician
- 4. Ranbir, SCD

Assisted by:

G P Srivastava, Assistant Engineer

Guided by:

Smt. Sadhana Kumar, DDG (E)

CONTENTS

Sr.No	Contents	Page No.
1	Introduction	1
2	Objectives	1
3	Measuring Instrument Used	2
4	Methodology	3
5	Data Analysis	4-7
6	conclusions	7-8
7	Table-I(North)	9
8	Map-I	10
9	Table-II (East)	11
10	Map-II	12
11	Table-III (South-West)	13
12	Map-III	14
13	Table-IV (West)	15
14	Map-IV	16
15	Table (V)&(VI) Pure DRM	17-18
16	Map-V	19
17	Table-VII (Primary Coverage Analog)	20
19	Table-VIII (One Km Data)	21
20	Annexure-I	22
21	Annexure-II	23
22	Annexure-III	24

Basic Data and Transmitter details

Transmitters Details:

1. Name of Station HPT(AIR), Bangaluru

LAT- N 13° 03' 52.1" 2. Location of the Transmitters

LON- E 77° 47' 02.1" (In 6 figure coordinates)

MSL-895 Meter

3. Description of terrain around the Urban, Vegetation

Site of Transmitters Moderate Traffic

4. Classification(Large city/urban/rural): Urban

5. Rated power of the Transmitter 200kW

6. Make Nautel

7. Model No. NX-200

8. Frequency of operation 612 kHz

28/04/2015

9. Date of Commissioning

Transmitting Antenna Details:

1. Type of Antenna Directional Pattern(Active/Passive)

2. Height of Tower 122.5 Meter

3. Effective height of antenna(Midbay) : NA

4. Type of Polarization Vertical

5. Antenna Gain(in dB) NA

1. INTRODUCTION

Digital Radio Mondiale (DRM) is one of the worldwide digital radio standards accepted by the ITU. The DRM standard has configurations (modes) suitable for frequencies up to 30 MHz and additional mode (DRM+) for frequencies up to band III. In order to migrate from analog AM transmission to digital (DRM), simulcast technology will be used for suitable migration for few years. Later on, full DRM or DRM only transmission will be on air from the vast network of AIR radio transmitters spread all over India.

2. OBJECTIVES

Director General, AIR vide their letter no. 5(4)/2011-D(TD/MW)/Bangalore dated 22/04/15 [Annexure III] requested Research Department to monitor the reception of DRM signal originating from medium-wave transmitter (200kW) of AIR-Bangalore in following configurations:

- 1. In Simulcast mode during normal transmission period.
- 2. In pure DRM mode during pause periods.
- 3. Survey to be done using professional receiver as well as commercial DRM receivers.

3. EQUIPMENTS USED

- Field strength meter along with loop antenna and tripod make: Anritsu model ML428-B
- Field strength meter and tripod make: Anritsu mode MS2713E with Antenna (Loop) make: Schwarzbeck model FMZB 1513.
- Professional DRM receiver

Make: Fraunhofer Model: DT700

- Garmin make Montana 650, GPS
- Morphy Richards commercial receiver
- · Dell Studio laptop computer
- Su-Kam sine wave inverter (1400 VA)
- Philips commercial receiver
- DRM-PC radio, Make: WIN RADIO, Model:G313e
- Active Antenna, Schwarzbeck
- Passive 1 meter length antenna
- Tools- assorted
- Mobile set
- Propagation Van (Tata Safari)

4. METHODOLOGY

AIR medium wave transmitter is situated at Hoskote (N 13° 03′ 52.1′′ E 77° 47′ 02.1′′), near city of Bangalore. The antenna is self supported radiating mast with one active and one passive element. The passive element lies in the north direction from active radiator. The transmitter is new with R.F. analog power of 200kW. It is capable of radiating Simulcast as well as pure DRM signals. In Simulcast mode, DRM power can be set @12dB, 14dB and 16dB less of full analog power.

As Hoskote is very near to the State of Tamil Nadu and Andhra Pradesh, we have selected 4 routes for survey viz. 1 North 2 East 3 West and 4 South-West. Route South-West and West covers majority of Karnataka state including capital city of Bangalore.

For full DRM reception route North-West has been selected as well as for checking analog primary coverage. For Simulcast transmission, AIR-Directorate has set parameters for Bangalore as follows:

DRM frequency (Fc+9) kHz Mode A

MSC 64 QAM SDC 16 QAM

Propagation Van (Tata Safari) has been equipped with all relevant equipments and one passive and one active antenna of 1 meter length installed on rooftop of the vehicle.

5. DATA ANALYSIS (SIMULCAST)

A. North Direction (Table-1& Map I)

Survey started with GPS marking of active radiating tower. Initially we took measurements at an interval of 5 kilometres (L.O.S.) and increased it up to 20 kilometres. The passive element of antenna system lies in North direction, as such it was expected that coverage will be less as compared to other directions.

Professional receiver DT700 worked very well and decoded audio of DRM signal on frequency 621kHz faithfully without audio drops up to 100 kilometre distance (L.O.S.), whereas first generation Morphy Richards worked only up to 45 kilometre. Analog signal was excellent throughout the route. The DRM power was at 16 dB \downarrow , and at 100 kilometre distance DRM power changed to 12 dB \downarrow , but no significant change in reception quality observed.

Geographically north side of transmitter is mainly open fields, highways and small settlements. Hence, not much problem was observed in DRM at 16dB \downarrow reception.

B. East Direction (Table-2 & Map II)

Survey team selected Bangalore-Tirupati highway on East direction. In this direction, professional receiver DT700 worked well only up to 90 kilometres and commercial DRM receiver worked only up to 40 kilometres. This route has more vehicular traffic as compared to north direction. Large vehicles when approaches towards DRM receiver's antenna, it affects it badly. Audio drops became more prominent in this case. Again in the city where electrical noise is high, audio drops was more prominent.

C. South-West (Table-3 & Map III)

In south-west direction, survey was conducted in many places in Bangalore city before approaching Mysore highway. Reception becomes difficult even for professional receivers in areas like BTM 2nd Stage. The area is mainly composed of high density homes, electrical machinery and very high vehicular traffic. MER drops to 11-13 dB from 22 dB in these areas. Similarly, analog reception was also found noisy. It was mainly due to presence of high level electrical noise in the vicinity.

In this route, professional receiver worked well up to a distance of 120 kilometres. Commercial receiver worked only up to 20 kilometres initially and again started working at 30 kilometres L.O.S. distance with audio drops. It is quite clear that commercial receivers like Morphy Richards cannot work in low DRM power in areas having high electrical noise. It cannot work properly where multipath propagation is severe.

D. West Direction (Table-4 & Map IV)

In west direction from transmitter, the first 25 kilometres lies in Bangalore city itself. Both the receivers work well up to radial distance of 15 kilometres on Old Madras Road with recording of commercial receivers MER as high as 22 dB. From 25 to 50 kilometres L.O.S. distance commercial receivers' audio accompanied with more or less regular drops. After 45 kilometres and onwards, it stopped decoding audio completely.

At the same time, professional receiver (DT700) worked well up to a distance of 130 kilometres with field strength (DRM) as low as $18 \text{ dB}_{\mu}\text{V/m}$. It may be due to very low electrical noise in these areas.

6. DATA ANALYSIS (PURE DRM) (TABLE-5 and 6 & Map V)

As DRM is supposed to work in pure DRM or DRM only mode for proper reception, survey was conducted in North-West direction from Hoskote (transmitter site) with 80 kW of DRM power.

Reception on professional receiver DT700 was excellent including reception in Bangalore city area. The reception was excellent up to L.O.S. distance of 210 kilometres with very low rate of audio drops. MER of 17-18 dB was observed at a distance of 200 kilometres.

Receptions on commercial receivers like Morphy Richards worked well up to a distance of 75-80 kilometres in open space.

7. ANALOG RANGE (PRIMARY)

For study purpose, primary coverage of analog signal (63 dB μ V/m) was checked on full 200 kW analog R.F. power. Reception of signal having field strength 63dB μ V/m was observed up to a distance of 170 kilometres in north-west direction.

8. R.F. POWER AT 1 KILOMETRE

For the purpose of checking R.F. power radiated and directional pattern of antenna, several field strength measurements were carried out around active radiator at full 200 kW power (612 kHz).

The maximum signal was observed in south direction (131 dB μ V/m) and minimum in the north-east direction (115 dB μ V/m). In the north direction it was 125dB μ V/m. The front to back field strength varies between 6 dB to 16 dB in direction north to north-east.

9. DRM RECEPTION IN MOVING VEHICLE ON RING ROAD, BANGALORE (ANNEXURE-I)

Plotted, time versus MER (mean) (Annexure I) in Simulcast mode all around Bangalore city, driving around on newly constructed ring road.

MER dropped below 20 dB on professional receiver (DT700), whenever propagation vehicle came near to big vehicles or approaches Metro tracks, FOB or tall buildings. Resultant graph of MER v/s Time is attached as annexure. One can see the large variations in MER value in city like Bangalore where as distance from transmitter is not much changed.

10. CONCLUSIONS

- Full DRM mode: From the data collected, it is clear that full DRM worked well in rural as well as in city areas. Coverage exceeds (210-230 kilometres) normal primary analog coverage by 15-20 % with less R.F. power (80 kW compared to 200 kW in analog). However this is valid only for professional receivers like DT700. First generation commercial receivers like Morphy Richards may work only up to 80 kilometres in open space. It will further reduce if receiver lies inside a home.
- Simulcast mode: In this mode, commercial receiver has worked only up to 50 kilometre (DRM at 16 dB↓ and R.F. power 200 kW) with audio drops likely to occur near Metro tracks, tall buildings, high vehicular traffic areas and industrial areas. At high electrical noise areas, it may stop altogether. Reception could not be improved much even

after increasing the power of DRM signal by 4 dB (DRM at $12 \text{ dB } \downarrow$). As such, DRM at 16 dB \downarrow is quite good for Simulcast transmission. Moreover, analog signal will experience additional noise if we increase DRM power at 12/14 dB \downarrow at analog power. In Simulcast mode, professional receiver has worked well up to a distance of 90-120 kilometres in different routes. It is due to the directional pattern of antenna used.

- Analog Mode: For checking primary coverage in pure Analog mode at full RF power of 200 kW, one route randomly selected. The observed coverage comes around 170 Km in North-West direction. Based on other data of simulcast mode where as Analog power is very near to 200 Kw, coverage map for analog transmission was prepared (Annexure-II).
- Role of commercial receivers in coverage: The quality of front end and processing capacity of commercial DRM receivers decide the coverage of transmission in DRM. The first generation receivers like Morphy Richards and Himalaya 2009 gives poor coverage. New modern DRM receivers are not available in Indian markets as such real coverage with good receivers cannot be projected. Different receivers give different values of MER at same spot/Location. Receivers having better MER will provide excellent audio compared with low MER value receivers.

Reception Survey of 200kW AIR (MW), DRM Transmitter (Bangaluru) in Simulcast transmission mode (16dB♦)

Route: Hyderabad Road Direction: North Date: 4-7/6/15

Sr.No	Time	Spot/Location	Radial Distance (km)	Field S (dBµV	Strength V/m)		nhofer E essional	OT-700 Receiver		ny Richa n. Receiv		Terrain	Remark
			(KIII)	DRM	Analog	SNR (dB)	MER (dB)	Subjective	MER (dB)	Sul	ojective		
						(uD)	(42)		(dD)	DRM	Analog		
1	1053	NH-207	5	46	111	32.6	30	ok	22	ok	ok	Light traffic, fields etc.	
2	1124	Yenagunte	10	54		30	41	ok		ok	ok	do	
3	1136	Siddanahalli	15	44	102	39	42	ok		ok	ok	do	
4	1155	SH#35	20	45	102	42	36	ok		ok	ok	do	
5	1217	do	25	42	98			ok	15	ok	ok	do	
6	1232	Sidlaghatta SH 35	35	37	96	34	31	ok	18	ok	ok	do	
7	1314	Near Chikballarpur	40	35		28.5	31.4	ok	14	NT	ok	do	
8-7/6	1135	Maranthalli NH 7	45	32	86	37	31	ok	17	ok	ok	do	Morphy audio up to 50 km.
9	1154	NH#7	55	19	80	30	25	ok	0	NT	ok	Open field/ National hw	
10	1210	Jyanthi Gram nh 7	65	24	81	27	23	ok	13	NT	ok	do	
11	1230	Adiganapalli NH 7	80	23	80	29	28	ok	12	NT	ok	do	
12	1306	NH#7	100			25	23	ok		NT	ok	do	
13	1322	do	110	10	72	4.4	10	NT		NT	ok	do	
	1322	do	110			8	14	NT		NT	ok	Rocky area.	DRM @12 db.

DRM Parameter (Fixed)

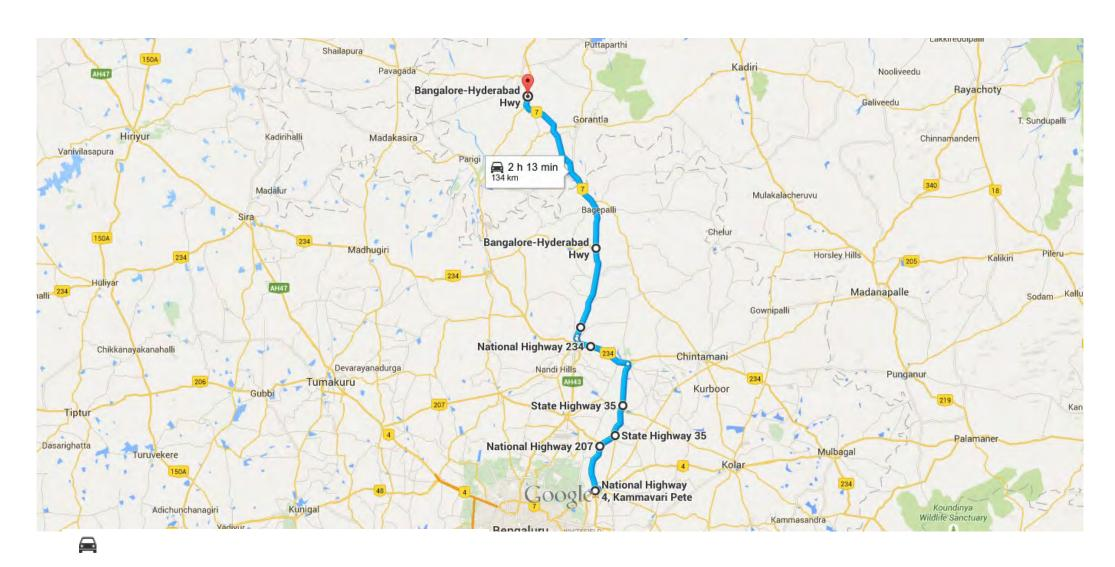
1.MSC: 64QAM

2. SDC: 16QAM

3. Inter leaver: Long

4. Mode: A

5. DRM Frequency: 621 kHz



Survey Route – North Direction from Hoskote.

Reception Survey of 200kW AIR (MW), DRM Transmitter (Bangaluru) in Simulcast transmission mode (16dB♦)

Route: Chitoor Road Direction: East Date: 3/6/15

Sr.No	Time	Spot/Location	Radial Distance (km)	Field S	Strength V/m)					y Richard Receive		Terrain	Remark
			(KIII)	DRM	Analog	SNR (dB)	MER (dB)	Subjective	MER (dB)		jective		
										DRM	Analog		
1	1205	Bang-Tirupati Rd	15	57	92	23.2	20.9	ok	10-12	NT	ok	Field, Village & Traft	
2	1248	do	25	40	80	35	29	ok		ok	ok	do	
3	1300	Before Kolar	35	41	62	34.3	32.9	ok		drops	ok	do	
4	1323	Kolar	40	28	82	29	28	ok	19-20	ok	ok	do	
5	1339	Near Seesandra	50	44	80	27.9	26.5	ok	16	drops	ok	do	
6	1409	Kantha raja circle	60	40		34	30	ok	7	NT	ok	do	Morphy NT@14 &12 db.
7	1528	Tirupati road	70	36	70	25	21	ok		NT	ok	do	
8	1538	do	80		68	24.5	24.9	ok		NT	noisy	do	
9	1550	do	90	38	66	22.2	21.9	ok		NT	noisy	do	
10	1615	do	102			7	13.4	NT		NT	noisy	do	
11	1651	do-	120	16	9.4	14.1		NT		NT	noisy	do	
12	1810	Chitoor bypass	145	-	-	-	ı	NT		NT	noisy	do	

DRM Parameter (Fixed)

1.MSC: 64QAM

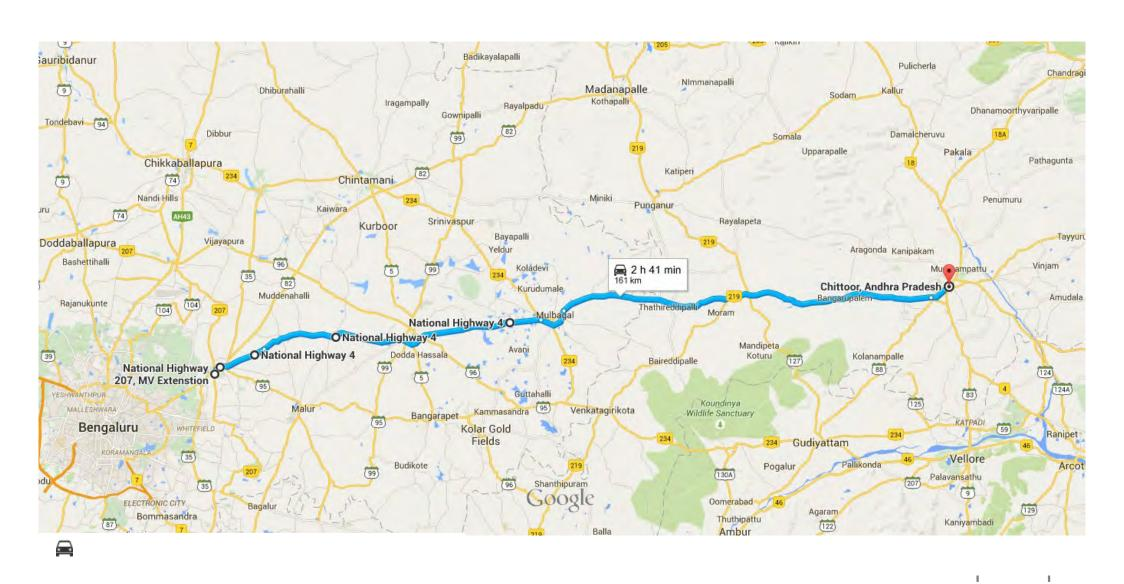
2. SDC: 16QAM

3. Inter leaver: Long

4. Mode: A

5. DRM Frequency: 621 kHz

Map-II



Survey Route – East Direction from Hoskote.

Reception Survey of 200kW AIR (MW), DRM Transmitter (Bangaluru) in Simulcast transmission mode (16dB♦)

Route: Hoskote-Bangalore-Mysore Direction: South-West Date: 5/6/15

Sr.No	Time	Spot/Location	Radial Distance	Field S (dBµV	Strength V/m)		nhofer D essional	T-700 Receiver		y Richar . Receive		Terrain	Remark
			(km)	DRM	Analog	SNR (dB)	MER (dB)	Subjective	MER (dB)	Subj	jective		
										DRM	Analog		
1	1042	Amar jyoti lay out	20	41	103	41	31	ok	22	ok	ok	Residential ,City, High rise.	
2	1130	BTM 2 nd stage	25	50	108	11.3	16.0	NT		NT	noisy	Crowded city area.	
3	1223	Kankapura road	30	33	90	34	28	ok	13	Drops	noisy	do	
4	1300	Mysore Highway	40	36	95	37	34	ok		NT	noisy	High Traffic, National HW	
5	1321	do	45					ok	11	NT	ok		
6	1338	do	55	29	86			NT		NT	noisy	do	
7	1356	Ghosia college	65	27	86	27	24	ok	14	Ok/nt	ok	do	Sometime directional in Morphy.
8	1501	Channapatna	75	25	82	23	23	ok	12	NT	ok	Residential, HW.	
9	1517	Toys emporium	80	25	84	12.9	16	Ok/drop	0	NT	ok	do	
10		do	80	27	83	18	17.5	ok	16	drops	ok	do	DRM@12db. No effect On DRM@14 db.
11	1553	Mysore HW	90	24	76	20	23	ok	16	drops	ok	Highway	
12	1614	do	100	19	74	19	20	ok		NT	ok	do	
13	1648	Near Mandya	120	20	74	24	23	ok		NT	ok	do	DRM in prof worked up to 128 km.
14	1731	SriRangpatna	137	18	72	12	16	NT		NT	ok	Village area.	

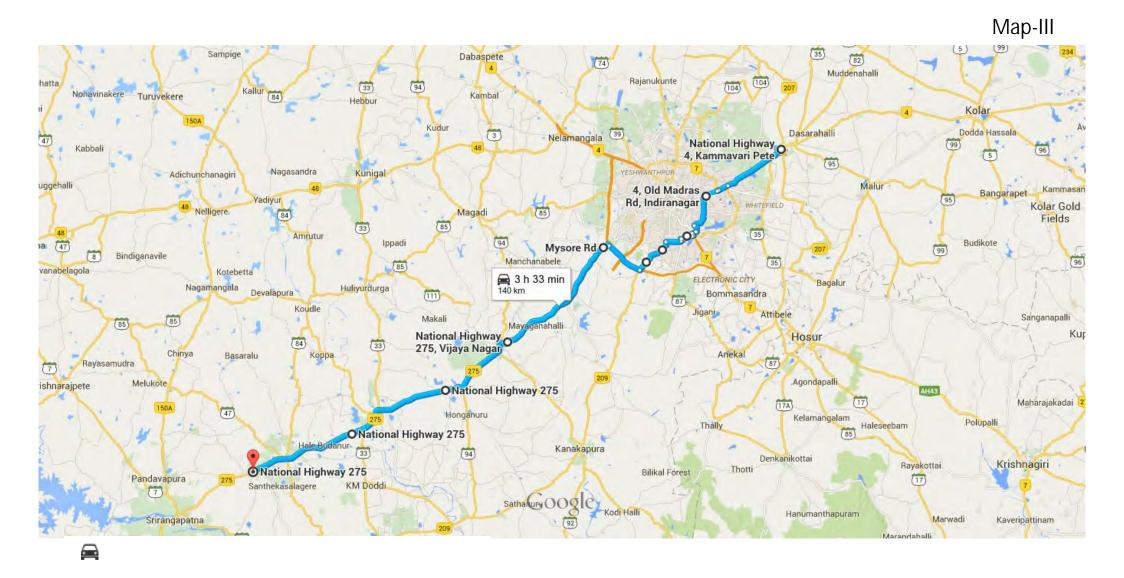
DRM Parameter (Fixed)

1. MSC: 64QAM 2. SDC: 16QAM

3. Inter leaver: Long

4. Mode: A

5. DRM Frequency: 621 kHz



Survey Route: South-West direction from Hoskote.

14

Reception Survey of 200kW AIR (MW), DRM Transmitter (Bangaluru) in Simulcast transmission mode (16dB♦)

Route: Bangalore-Hassan-Mangalore Direction: West Date: 5/6/15

Sr.No	Time	Spot/Location	Radial Distance (km)	Field S (dBµV	Strength V/m)		nhofer D essional	T-700 Receiver		y Richar Receive		Terrain	Remark
			(KIII)	DRM	Analog	SNR (dB)	MER (dB)	Subjective	MER (dB)		jective		
										DRM	Analog		
1	1052	Madras Road	5	45	112	-	-	ok	-	ok	ok	Very high Traffic. City	
2	1140	-do-	10	53	110	40.9	30.6	ok	-	ok	ok	-do-	
3	1154	Old Madras Road	15	49	101	30	28	ok	17-22	ok	ok	-do-	
4	1235	M G ROAD	21	45	98	26.9	26	ok	-	Few drops	ok	High rise buildings, crowded	
5	1327	Near Yashwantpur	25	44	104	15.5	19.0	ok	7-19	drops	ok	High traffic, city	
6	1511	Tumukarurd	40	34	92	30.5	30.2	ok	11-19	Few drops	ok	NH, Traffic	
7	1540	NH 48 Manglorerd	50	32	92	31	27	ok	11-15	NT	ok	do	Morphy at 55 km.
8	1606	do	70	27	84	27	29	ok	-	NT		do	
9	1627	do	80	25	83	22	20	ok	-	NT	ok	do	
10	1645	do	100	24	81	16	19	ok	12	NT	ok	do	
11	1712	Alisondranh 48	120	19	78	19	21	ok	12	NT	ok	do	
12	1758	Honennahallinh 48	135	18	75	17.5	18.3	ok/drp	15	NT	ok	Med traffic, vegetation.	
13	1808	Near Hosur villnh 48	138	12	70	12	-	NT	-	NT	ok	do	
Could	not chai	nge to 14/12 db DRM b	y the Trans	mitter s	taff.								

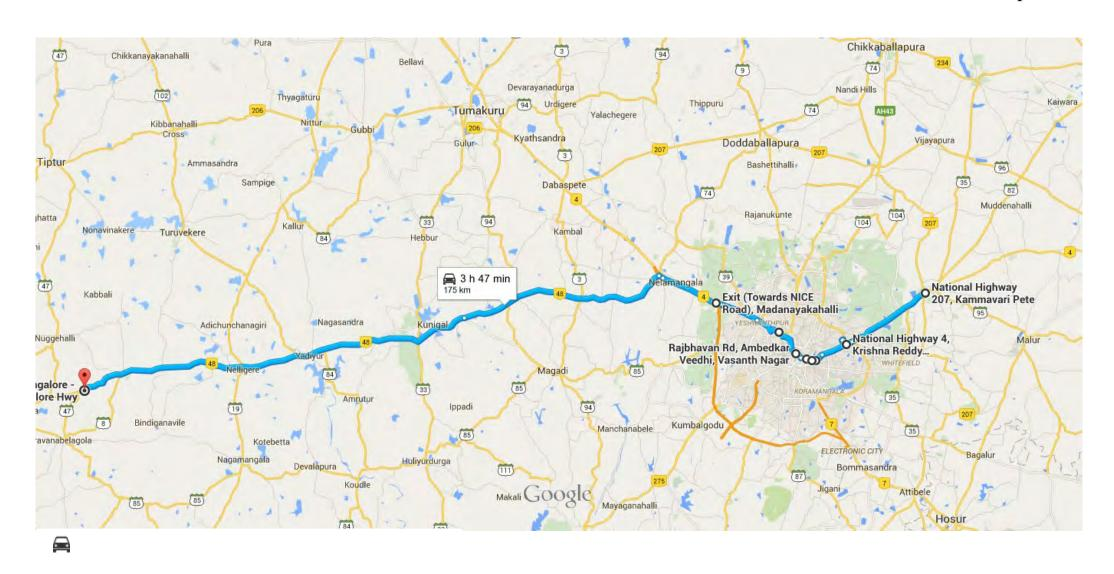
DRM Parameter (Fixed)

1.MSC: 64QAM 2. SDC: 16QAM

3. Inter leaver: Long

4. Mode: A

5. DRM Frequency: 621 kHz



Survey Route-West direction from Hoskote

16

Table No. V

Reception Survey of 200kW AIR (MW), DRM Transmitter (Bangalore) in Full DRM mode (80kW)

Route: Hoskote-Bangalore-Tumakuru Direction: North West Date: 7-8/6/15

Sr.No.	Spot/Location	Radial	Field Strength		er DT700			Richards	Terrain	Remarks &Time
	& LAT/LONG	Distance (km)	(dBµV/m)		onal Recei		(Comm. R			
	LAT/LONG	(KIII)	DRM	SNR(dB)	MER(dB)	Subjective	MER(dB)	Subjective		
	Madras Road	5	90	21.3	21.5	ok	18	ok	City, High-rise	2331
1									Crowded area.	
2	do	10	85	23	25	ok	26	ok	do	2344
3	NR lay out Bangalore.	15	88	26.4	26	ok	27	ok	do	2359
4	Near Ulsoor Lake	20	85	26	24	ok	18	ok	City residential	0021
5	Ulsoor road Bangalore.	20.5	78			ok	18	ok	do	
6	M.S.Rammaiah Road	25	85	24	22	ok	18	ok	do	0105
7	BMTC bus stop, Tumakuru rd	30	75	23	21	ok	17	ok	do	0129
8	Tumakuru road	40	76	24	22	ok	16	ok	Highway, Heavy moderate Traffic	
9	NH#4	50	68	20.5	20.0	ok	19	ok	do	0234
10	do	65	58	20	21	ok	13-15	ok	do	
11	Tumakuru City	75	60	22	20	ok	18	ok	Highway, Fields	0324
12	Honavar Road	85	55	20	18	ok	12	Drops	do	0350
13	do	90	56	21	19	ok	9	Drops	do	
14	Tiptur	144	44	25	23	ok		NT	do	0530
Transi	mission end time, could not prod	ceed furthe	r.							1

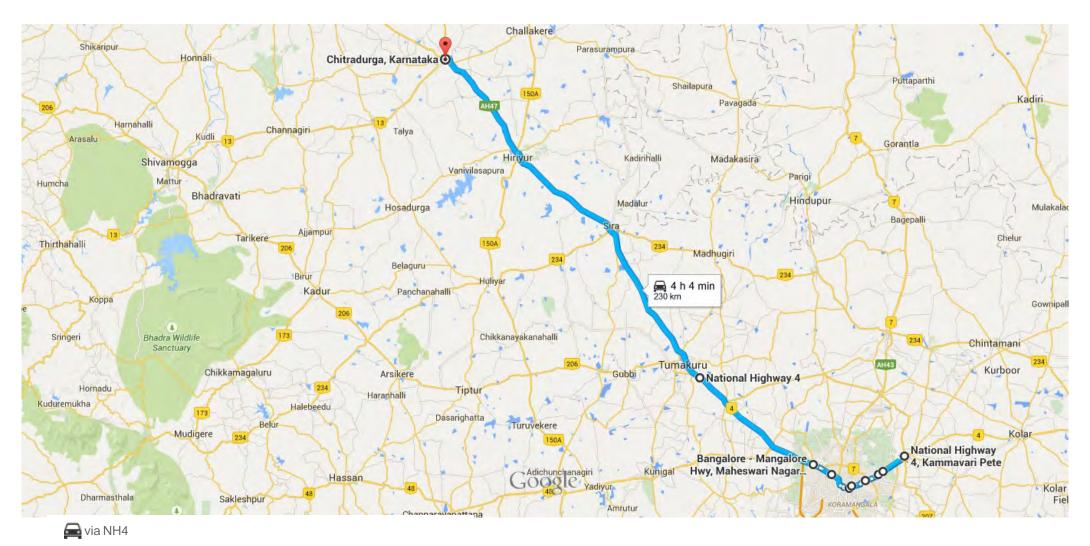
Reception Survey of 200kW AIR (MW), DRM Transmitter (Bangaluru) in Full DRM mode (80kW)

Route: Bangalore-Tumakuru-Chitradurge Direction: North West Date: 11/6/15

Sr.No.	Spot/Location &	Radial Distance	Field Strength (dBµV/m)		hofer DT		Morphy (Comm. B		Terrain	Remarks
	LAT/LONG	(km)	DRM	`	(Professional Receiver) SNR(dB) MER(dB) Subjective		(Comm. Receiver) MER(dB) Subjective			
1	Sira Hiriyur Road	170		20	20	ok		NT	Highway	1605
2	Near Chitradurge	180	40	19	22	ok		NT	do	1625
3	Chitradurge	200	39	17	19	ok		NT	do	1651

Audio stopped at L.O.S distance of 210 Km. Effective range may be taken as 205 Km in full DRM mode @ 80 Kw power.

Map-V



Survey Route- North-West direction from Hoskote (Full DRM)

Reception Survey of 200kW AIR (MW), DRM Transmitter (Bangaluru) in Simulcast transmission mode (16dB♦)

Route: Hoskote-Bangalore-Tumakuru Direction: North West Date: 7-8/6/15

Sr.No	Time	Spot/Location	Radial Distance (km)		Strength V/m)		nhofer D ssional	T-700 Receiver	_	y Richards . Receiver		Terrain	Remark
			(KIII)	DRM	Analog	SNR (dB)	MER (dB)	Subjective	MER (dB)	Subje			
										DRM	Analog		
1	1302	Madras Bombay Trunk rd	52	32	90	29	28	ok	9	Drops	ok	Highway & fields.	
2	1401	Tumakuru Sira Road	95	10	71	14	17	Drops		NT	ok	do	
3	1412	do	100			12	16	NT		NT	OK	do	Audio stopped on DT 700
4	1542	Sira- Hiriyur Road	150		67			NT		NT	ok	do	
5	1603	do	170		62			NT	1	NT	OK	do	Primary Analog coverage.

DRM Parameter (Fixed)

1. MSC: 64QAM

2. SDC: 16QAM

3. Inter leaver: Long

4. Mode: A

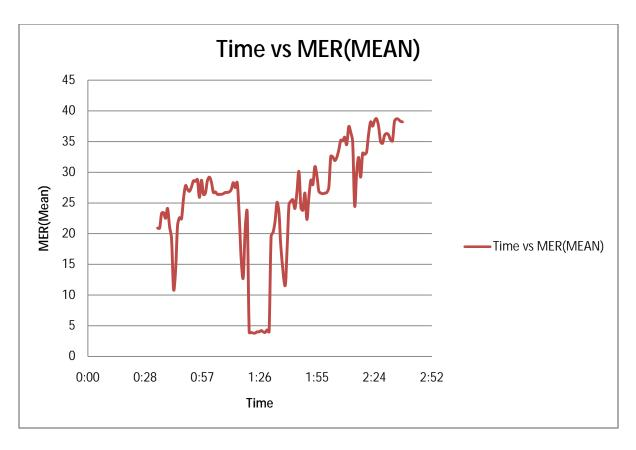
5. DRM Frequency: 621kHz

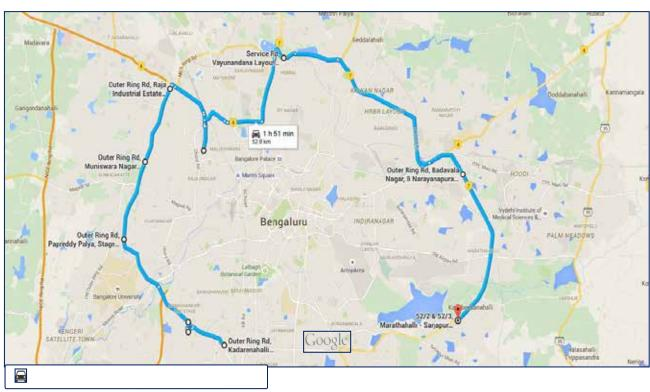
Reception Survey of 200kW AIR (MW), DRM Transmitter (Bangalore) in Simulcast transmission mode.

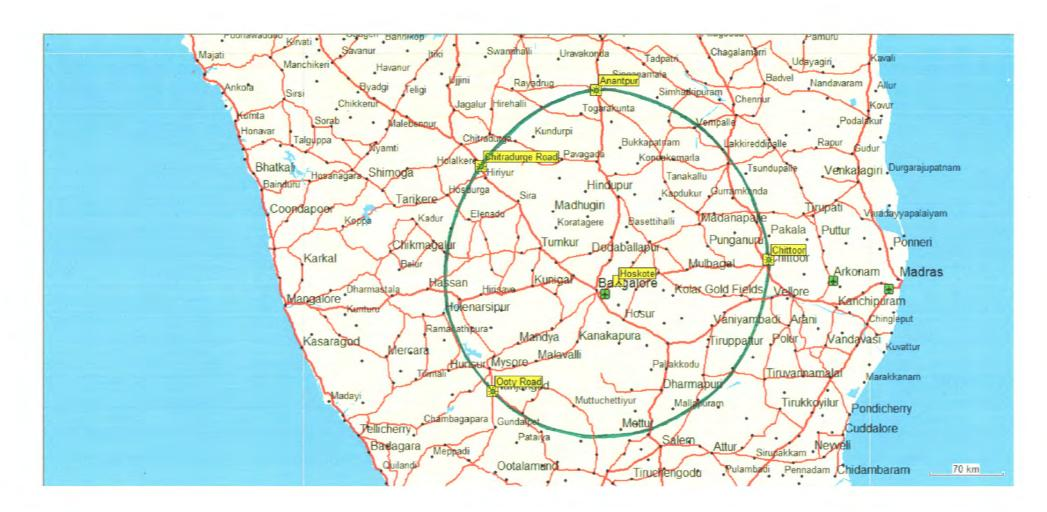
Table:VIII

Field strength measurement at 1Km distance around the radiating mast.

Sr.No.	Direction/Radial	Spot/Location	LAT/LONG	Field Strength (dBµV/m)	Terrain	Remark
1	North East	Kolar Road	N 13 04 28.1 E 77 47 26.6	115	Highway. High Traffic	
2	North East	Venkatappa Road Hoskote	N 13 04 14.3 E 77 47 27.4	126.8	-do-	
3	East	Hoskote City	N 13 03 57.5 E 77 47 36.7	126	Residential	
4	South East	Hoskote City	N 13 03 26.6 E 77 47 22.2	132	Residential, Open area.	
5	South	Hoskote	N 13 03 21.6 E 77 46 52.3	131	Agriculture field.	
6	South	Hoskote	N 13 03 18.4 E 77 47 00.8	128	Highway, Med traffic	
7	North	Hoskote	N 13 04 23.7 E 77 46 58.6	125	Residential	
8	North	Hoskote	N 13 04 23.5 E 77 47 09.8	118	Residential	
9	North West	Hoskote	N 13 04 24.0 E 77 46 47.6	126	Residential	
10	West	Hoskote	N 13 03 52.1 E 77 47 02.1	130	Highway	









Contour map of primary Coverage area for 200kW AIR Transmitter located at Hoskote, Bangaluru (Karnataka)

DECTS) SA NOT PRASAL

By Speed Post

PRASAR BHARATI
DIRECTORATE GENERAL: ALL INDIA RADIO
(PLANNING & DEVELOPMENT UNIT)

No. 5(4)/2011-D (TD/MW)/ Bangalore / 33

Date: 22/04/15

Addl Director General (E-R&D) All India Radio & Doordarshan 14-B, I.P Estate, Ring Road New Delhi- 110002.

Subject: Reception survey of 200 KW MW AM-DRM transmitter at Bangalore

With reference to above cited subject, 200 KW MW AM-DRM transmitter at Bangalore will come on air shortly. It is requested to make all necessary arrangement for reception survey of this newly installed transmitter in coordination with ADG (SZ) and DDG Bangalore in all the modes as below.

- In simulcast mode during normal transmission period.
- 2. In pure DRM mode during pause period

Survey has to be done with the help of both professional as well as commercial DRM receiver. Report of the survey will be submitted to this office accordingly.

(S.K Saxena)

Dy. Director General (E-TD)

For director general

Tel no. 011-23421592

Copy to:

 ADG (SZ), AIR & DD Shivananda Salai, Chennai-600005 for extending necessary help and coordination to the team of O/o ADG(R&D).
 DDG HPT AIR, Raj Bhavan Road Bangalore 560204 for extending necessary help and coordination to the team of O/o ADG(R&D).